UNITED STATES DEPARTMENT OF THE INTERIOR NATIONAL PARK SERVICE

## NATIONAL REGISTER OF HISTORIC PLACES INVENTORY -- NOMINATION FORM

61-101-100-100-100-100-100-100-100-100-1		
FOR NPS	ie only	٨
		Š
RECEIVED		8
,,,,,,,,,,,,,,,,,,,,,,,,,,,,,,,,,,,,,,,	•	
	#	Ñ

SEEII		<i>O COMPLETE NATIONAL R</i> COMPLETE APPLICABLE SE			
NAME					
HISTORIC Yakima	a Park Stockade Group				
AND/OR COMMON North	and South Blockhouse	s, Museum, and Stocka	de at Sunrise		
LOCATION					
STREET & NUMBER	;	•			
Sunrise (Yakima Park)			NOT FOR PUBLICATION		
		VICINITY OF	congressional distr 3rd	ICT	
STATE Washingto	n		COUNTY Pierce	053	
CLASSIFIC					
CATEGORY	OWNERSHIP	STATUS	PRES	ENT USE	
X_DISTRICT	X_PUBLIC	xoccupied (Seasonally)	AGRICULTURE	-XMUSEUM	
BUILDING(S)	PRIVATE	UNOCCUPIED	COMMERCIAL	PARK	
SITE	PUBLIC ACQUISITION	WORK IN PROGRESS  ACCESSIBLE	EDUCATIONALENTERTAINMENT	PRIVATE RESIDEN	
OBJECT	_IN PROCESS	_YES: RESTRICTED	GOVERNMENT	—RELIGIOUS  —SCIENTIFIC	
	BEING CONSIDERED	YES: UNRESTRICTED	INDUSTRIAL	TRANSPORTATION	
		_NO	MILITARY	XOTHER GOV t	
AGENCY					
REGIONAL HEADQUA	RTERS: (If applicable)				
National Par		Northwest Regional Of	ffice		
STREET & NUMBER				-	
Westin Build	ing, 2001 Sixth Avenu	ue		<del></del>	
city.town Seattle	· · · · · · · · · · · · · · · · · · ·	VICINITY OF	STATE Washingto	on c	
LOCATION	OF LEGAL DESCR	IPTION			
COURTHOUSE. REGISTRY OF DEEDS, E	TC National Park Ser	rvicePacific Northwe	est Regional O	ffice	
	ding, 2001 Sixth Aver	nue			
city.town Seattle			state Washington		
REPRESEN 1) List of	TATION IN EXIST f Classified Structur c Northwest Regional	ING SURVEYS res inventory Office inventory			
3)Nation	al Register				
DATE 1) 1976 2) 1982	3) In Process	&FEDERAL _STATE	_COUNTY _LOCAL		
	National Park Service	2			
city.town 1) and	d 3) Washington		STATE D.C		

#### 7 DESCRIPTION

#### CONDITION

CHECK ONE

**CHECK ONE** 

\_\_EXCELLENT

\_\_DETERIORATED

\_UNALTERED (Partial)

X ORIGINAL SITE

DATE\_

\_\_MOVED

\_\_FAIR

\_\_RUINS

DESCRIBE THE PRESENT AND ORIGINAL (IF KNOWN) PHYSICAL APPEARANCE

The Yakima Park Stockade group, sometimes referred to only as the Stockade, consists of three buildings and a vertical log "stockade" fence enclosing a utility yard. The buildings were constructed between 1930 and 1943, from a design with roots in frontier architecture of the Pacific Northwest.

The first building constructed was the south blockhouse. The building is a wood-frame structure on a completed in 1930. stone foundation with log siding. The two-story building is square in plan and has a hip roof finished with cedar shakes. The log siding has saddle-notched corners. The stone foundation wall, which has a stepped batter at the corners, extends to the height of the window sill. The batter of the wall was chosen "to essentially reduce the squareness of the first floor." The second story overhangs the first story and the whole log rafters project from the overhangs. The building originally served as the administrative and interpretive center for the Yakima Park region. Since the completion of the remainder of the development in the 1940s, the building has been used for seasonal housing. The building was remodelled in 1954. During a second remodelling in 1980-82 plumbing and electrical fixtures were replaced. and new drywall, acoustical tile ceilings, and vinyl floor covering were installed. The present cedar shake roof dates from 1976 and is identical in material to the original roof. A few of the projecting log rafter tails were also replaced at the same time.

The stockade is a vertical log fence surrounding a small utility area to the west of the visitor center. Large double gates that allow vehicular access are in the north wall of the stockade fence. The stockade originally housed a 1930s utility building which doubled as a mess hall. That building was torn down. A new one-story chlorinator plant of grooved, "split-face" concrete blocks was constructed inside the stockade along the north wall during 1985. The stockade functions well in hiding maintenance and utility paraphenelia that could otherwise disturb the magnificent scenery.

The north blockhouse and the visitor center were both started in 1939, but construction was not finished until 1943. The north blockhouse on the exterior is similar in design to the south blockhouse. The building's wood frame sits on a stone foundation wall that extends to sill height. The hip roof is finished with cedar shakes. The logs of the exterior walls have saddle-notched corners and axe-cut ends. The second story overhangs the first and the log beam ends project out emphasizing that overhang. The battered stonework of this building is more regular than that of

#### PERIOD

#### AREAS OF SIGNIFICANCE -- CHECK AND JUSTIFY BELOW

PREHISTORIC	_ARCHEOLOGY-PREHISTORIC	COMMUNITY PLANNING	LANDSCAPE ARCHITECTURE	RELIGION
1400-1499	ARCHEOLOGY-HISTORIC	CONSERVATION	LAW	SCIENCE
1500-1599	AGRICULTURE	ECONOMICS	LITERATURE	SCULPTURE
1600-1699	&_ARCHITECTURE	EDUCATION	MILITARY	_SOCIAL/HUMANITARIAN
_1700-1799	ART	ENGINEERING	MUSIC	THEATER
1800-1899	COMMERCE	EXPLORATION/SETTLEMENT	PHILOSOPHY	_TRANSPORTATION
x_1900-Presen	t_communications	INDUSTRY	POLITICS/GOVERNMENT	OTHER (SPECIEV)
		INVENTION		

Ernest A. Davidson and A. Paul Brown,

SPECIFIC DATES 1930 - Present

BUILDER/ARCHITECT National Park Service Landscape Engineering Division

STATEMENT OF SIGNIFICANCE

The Yakima Park Stockade, as it is now known, is a classic example of an exaggerated rustic style. The complex was designed by landscape architect Ernest A. Davidson and architect A. Paul Brown. The complex is a thoughtful combination of natural materials used in traditional forms, thus meeting the standards that were forming within the National Park Service for an architecture suitable to the magnificent scenery of western parks.

The buildings were constructed to serve as the administrative offices, living quarters, and community building for the Yakima Park area. The park did have problems funding the ambitious project through the years, so portions were constructed as funding became available.

The idea for log buildings with a frontier bent came from landscape architect Davidson who explained his choice as follows:

Some time was spent on consideration of a suitable type of Government headquarters building for erection in Yakima Park. It was desired to make our construction there as well suited to its landscape environment as possible, and more than that, we wished to build into the structures as much of local or historical interest as might be secured without sacrificing other values. Yakima Park was known as a summer rendezvous of Yakima and other Indian tribes. Since their "architecture" offered no possibility of adaption, the next step was taken to the time when white pioneers of the locality erected buildings for protection against Indians or other enemies. The Historical Museum at Tacoma was searched for pictures of old structures, with a log blockhouse type in mind, which seemed quite adaptable. In December of 1929 I made a rough sketch of a headquarters building along these lines, and the preliminary plan was completed in our office by A. Paul Brown in February, 1930, approved, and final plans

#### 9 MAJOR BIBLIOGRAPHICAL REFERENCES

See attached.

	<del> </del>			······
10 GEOGRAPHICAL DATA				
ACREAGE OF NOMINATED PROPERTY ADDROX.	3.5			
UTM REFERENCES				
A[1,0] [6] 0,3 [3,8,5] [5,1 [9,6]	2,5 ,0	ві, ІІІ,		1
ZONE EASTING NORTHING		ZONE EAST	ING NORTHING	•
	<del></del>			
VERBAL BOUNDARY DESCRIPTION				<del></del>
The landmark boundary begins at				
then due west to a point 100 fe				
a point 100 feet north of the s	tockade,	then due east	to a point north	vest of
the comfort station, then due				
enclosed map.	<b>- 18</b> -7			
		· · · · · · · · · · · · · · · · · · ·		······································
LIST ALL STATES AND COUNTIES FOR	PROPERTIES	OVERLAPPING ST	ATE OR COUNTY BOUNDA	ARIES
STATE C	ODE	COUNTY		CODE
N/A				
	ODE	COUNTY		CODE
N/a				
11 FORM PREPARED BY				
NAME / TITLE				
Laura Soullière Harrison		<b>A</b> :	rchitectural Histo	orian
ORGANIZATION			DATE	-
National Park Service - Southwe	est Region	nal Office	1985 TELEPHONE	
P.O. Box 728				
CITY OR TOWN	<del></del>		(505) 988-6787 STATE	
Santa Fe	New Mexico			
	N. A 577.00	•		
12 CERTIFICATION OF NOMI				
STATE HISTORIC PR				
YES	NO	NONE.	<del></del>	
		STAT	E HISTORIC PRESERVATION OFF	FICER SIGNATURE
In compliance with Executive Order 11593, I here				
Historic Preservation Officer has been allowed 90	days in whic	h to present the nom	ination to the State Review	Board and to
evaluate its significance. The evaluated level of sig	inificance is	NationalSta	teLocal.	
FEDERAL REPRESENTATIVE SIGNATURE				
TITLE			DATE	
FOR NPS USE ONLY	V 31 - 17X			
I HEREBY CERTIFY THAT THIS PROPERTY IS II	NCLUDED IN	THE NATIONAL REC	HSTER	
			DATE	
DIRECTOR, OFFICE OF ARCHEOLOGY AND HI	STORIC PRES	ERVATION		
ATTEST:			DATE	
KEEPER OF THE NATIONAL REGISTER				
이 이렇게 깔끔 모르게 하는 그리는 그리고 하를 했다.	23 2 25			

### United States Department of the Interior National Park Service

# National Register of Historic Places Inventory—Nomination Form



Continuation sheet

Item number

7

Page 2

the south blockhouse. The interior of this building, like the south blockhouse, has been completely remodelled although the exterior remains as it looked originally. The building is used for seasonal housing.


The most imposing of the structures is the visitor center, originally known as the "campers' shelter" and then the museum. Its front elevation to the east is flanked and partially hidden by the north and south blockhouses which frame it so masterfully. To the west and rear of the building is the rectangular stockade. An enormous picture window on the building's south wall looks out to the snow-covered slopes of Mount Rainier and provides some passive solar heat for the building. The log walls of this oneand-a-half story structure rest on a stone foundation, like the The logs are saddle-notched at the corners. blockhouses. gable roof is finished with cedar shakes and it has a ridge log that overhangs both gable ends. Gable ends are finished with vertical log slabs as are the sections of wall between the clerestory windows above the entrance. That entire upper section of wall on the east overhangs the building's first floor. but not to the exaggerated extent found in the blockhouses. clerestory windows are repeated on the west elevation. fireproof doors provide access to the building's main room from the exterior.

The exposed roof structure of logs and rough-cut decking provides a rugged appearance on the interior. The pratt-truss logwork supports the roof purlins and rafters above. The trusswork is reinforced with tie rods, undoubtedly necessary because of the heavy snow loads. New spotlights have been attached to the historic fabric on the interior to highlight the interpretive Some appear to be placed where original lights were. Suspended acoustical panels were also added to cut down on interior noise. Interior walls are the exposed logs. On a sunny day the most used portion of the room is the south end which is outfitted with a telescope through which a viewer can see parties climbing the northwest slopes of Mount Rainier. At the north end of the main room is an enormous coursed rubble fireplace, added The fireplace opening is approximately 4.5x6 feet and holds simple andirons. Behind the fireplace at the north end of the building are two levels of office and storage space, the partitions of which appear to have been moved several times. new floor of the main room is wood boards laid diagonally.

Included in this nomination is the landscape approach immediately

### United States Department of the Interior National Park Service

# National Register of Historic Places Inventory—Nomination Form



Continuation sheet

Item number 7

Page 3

in front of the buildings, including the stone curbing and terracing, the stone steps, the paths, and the flagstaff.

### **United States Department of the Interior**National Park Service

# National Register of Historic Places Inventory—Nomination Form



Continuation sheet

Item number 8

Page 2

completed in July. 1

The plans were drawn so that the development could be constructed in three stages. The first unit--the south blockhouse--was constructed during the summer and fall of 1930 as well as a temporary equipment shed (used as a mess hall) within the vertical log stockade. The foundation stones for the blockhouse were brought in from a slide about one mile away. A stand of white pine for the log walls and framing came from the White River area, about 12 miles from the site. The roof shakes were made in the Carbon River district and hauled 80 miles to the The south blockhouse, then known as the administrative building had two offices, a living and dining room, and a kitchen on the first floor, and six bedrooms and two baths above. Funding for the rest of the development did not appear until 1939, when Public Works Administration funds were set aside for the construction of the north blockhouse and the community building, then known as the "campers' shelter." Due to further money problems, the buildings were not completed until 1943.

The designer of the development, Ernest A. Davidson, commented on the development:

It is true that, purely from a landscape viewpoint, the whole development might be classed as a failure since the area is far less attractive than it was before the development took place. On the other hand, the project may be considered one of the great successes since the general result obtained is far superior in appearance to those other development with which comparison may be made, and which, "just grew," like Topsy.<sup>2</sup>

Part of the development's success was due to its visual impact. The large grassy setback at the front (east) elevation, the open

<sup>1</sup> Ernest A. Davidson, Associate Landscape Architect, Landscape Work in Connection with Development of the Yakima Park Area including approach Highway within Mt. Rainier National Park, a report to Thomas C. Vint, Chief Landscape Architect, no date or pagination, circa fall 1930.

<sup>2</sup> Erwin N. Thompson, Historic Resource Study: Mount Rainier National Park (Denver: National Park Service, Denver Service Center, 1981), p. 168, quoting from Davidson, White River Inspection Trip, October 28-31, Park Development, Construction Programs, Archives, Mount Rainier National Park.

### United States Department of the Interior National Park Service

# **National Register of Historic Places Inventory—Nomination Form**



Continuation sheet

Item number 8

Page 3

feeling of the low, sub-alpine vegetation to the west and south, and the snow-covered slopes of Mount Rainier as a backdrop gave the development the vast expanse it needed to present that wild, frontier appearance.

Ernest A. Davidson was a landscape architect who did lots of fieldwork, particularly design of roadways and bridges in parks in the Pacific northwest. Davidson was not formally trained as a landscape architect. He had been a bank cashier prior to joining the Park Service, and had taken some courses in landscape architecture at Washington State. His drafting was good, though, so the chief landscape architect of the service hired him and Davidson received on-the-job training and learned fast about environmental design. A Paul Brown was an Englishman who worked for Gilbert Stanley Underwood, architect of the Ahwahnee and other monumental rustic buildings. His particular strengths, according to one of his peers, were in the design of structures as evidenced by his fine work in this complex. 4

<sup>3</sup> Telephone interview with Merel Sager, retired NPS landscape architect, conducted by William C. Tweed, August 18, 1976.

<sup>4</sup> Telephone interview with William Carnes, retired NPS landscape architect, conducted by William Tweed, August 31, 1976.

United States Department of the Interior National Park Service

# National Register of Historic Places Inventory—Nomination Form



Continuation sheet

Item number

Page 1

Davidson, Ernest A. <u>Landscape Work in Connection with Development of the Yakima Park Area including approach Highway within Mount Rainiter National Park</u>, A Report to Thomas C. Vint, Chief Landscape Architect, no date but probably autumn, 1930. On file at Mount Rainier National Park.

National Park Service, Pacific Northwest Regional Office, Cultural Resources Division. <u>Historic Building Inventory, Mount Rainier National Park</u>. Seattle: National Park Service, 1983.

Telephone interview with William G. Carnes, retired NPS landscape architect, August 31, 1976.

Telephone interview with Merel Sager, retired NPS landscape architect, August 31, 1976.

Thompson, Erwin N., <u>Historic Resource Study, Mount Rainier National Park</u>. Denver: National Park Service, 1981.

Tweed, William, Laura E. Soulliere, and Henry G. Law, <u>National Park Service Rustic Architecture: 1916-1942</u>. San Francisco: National Park Service, 1977.



## South (left) and North (right) Blockhouses Yakima Park Stockade Group

NPS Photo by Laura Soullière Harrison 8/85

Mount Rainier National Park



Front Elevation of Museum (left) and North Blockhouse (upper right)

Yakima Park Stockade Group MountRainier National Park



North and South Blockhouses and Museum with Mount Rainier in background Yakima Park Stockade Group

Mount Rainier National Park



### Parking Lot and North Blockhouse

Yakima Park Stockade Group Mount Rainier National Park



### North Blockhouse, Northeast Corner

Yakima Park Stockade Group Mount Rainier National Park




#### North Blockhouse, Southwest Corner

Yakima Park Stockade Group MountRainier National Park




South Blockhouse (left), Museum (center), and North Blockhouse (right) Yakima Park Stockade Group Mount Rainier National Park NPS Photo by Laura Soullière Harrison



Corner detail of North Blockhouse (right) with Museum in Background Yakima Park Stockade Group Mount Rainier National Park



Corner Detail of North Blockhouse with Museum in Background Yakima Park Stockade Group Mount Rainier National Park



## Front Entrance, Museum Vakima Park Stockade Group

Yakima Park Stockade Group Mount Rainier National Park



Looking South between South Blockhouse and Museum Yakima Park Stockade Group Mount Rainier National Park



### Yakima Park Stockade Group

Yakima 'ark Stockade Group Mount Rainier National Park

Blockhouse Corner Detail



Original Lamp above Front Entrance to South Blockhouse Yakima Park Stockade Group

Mount Rainier National Park

NPS Photo by Laura Soullière Harrison
8/85



South Elevation of Museum with Picture Windows looking out toward Mount Rainier Yakima Park Stockade Group

MountRainier National Park



# Stockade Looking East toward North Blockhouse

Yakima Park Stockade Group Mount Rainier National Park



#### Southern Portion of Stockade

Yakima Park Stockade Group MountRainier National Park



# Museum (left) and North Stockade Wall Yakima Park Stockade Group

Mount Rainier National Park



## Looking North out of the Stockade Gates Yakima Park Stockade Group

MountRainier National Park



### Yakima Park Stockade Group

North Stockade Fence

Mount Rainier National Park



Yakima Park Stockade Group Mount Rainier National Park

Stockade Gate



#### Line Dawle Stankada Croun


Stockade Gate

Yakima Park Stockade Group Mount Rainier National Park



# Stone Steps and Ramp in front of North Blockhouse

Yakima Park Stockade Group Mount RainierNational Park



Stone Curb Bordering Parking Lot and Stone Terracing in front of (East) the Yakima Park Stockade Group. Yakima Park Stockade Group

Mount Rainier National Park

NPS Photo by Laura Soullière Harrison
8/85



### Stone Steps and Adjacent ramp leading up to Yakima Park Stockade Group.

Yakima Park Stockade Group Mount Rainier National Park

Mount Rainier National Park

NPS Photo by Laura Soullière Harrison



### Fireplace, Museum Lobby Yakima Park Stockade Group

MountRainier National Park



Details of Roof Structure, Museum Lobby Yakima Park Stockade Group Mount Rainier National Park



#### Yakima Park Stockade Group Mount Rainier National Park

NPS Photo by Laura Soullière Harrison 8/85

Interior. Museum Lobby



Looking out the Observation Window. South Elevation of the Museum Yakima Park Stockade Group MountRainier National Park

MountHaimler National Park

NPS Photo by Laura Soullière Harrison
8/85