

Double Arch Bridge, Natchez Trace Parkway Williamson County, Tennessee
Our Nation's first segmentally constructed concrete arch bridge.




## Blue Ridge Parkway

Near Floyd, Virginia

This 469-mile-long scenic parkway in Virginia and North Carolina spirals and winds its way from the valleys to the mountain tops.

STAMP



The Gatlinburg Spur, Foothills Parkway
Great Smoky Mountains National Park
This connector road, which proceeds through a
tunnel and crosses a bridge, was reconstructed
3 ft below its former grade to improve safety.


STAMP



### Cumberland Gap Tunnel, Tennessee Portal Cumberland Gap National Historical Park

This tunnel, which runs from Cumberland Gap, Tennessee, to Middlesboro, Kentucky, was constructed to permit restoration of the historic Cumberland Gap to its 1700's appearance and to improve traffic safety.

STAMP



Forehand Hollow Bridge, Natchez Trace Parkway Williamson County, Tennessee

This 900-ft-long bridge rises 100 feet above the basin floor as it curves gracefully into the woodlands.

STAMP




#### Cherohala Skyway

Nantahala Forest, North Carolina

This picturesque forest road follows the mountainous ridges of Tennessee (Cherokee National Forest) and North Carolina (Nantahala National Forest).

STAMP




## Clara Barton Parkway

Montgomery County, Maryland, and Washington, D.C.

This roadway preserves a park-like setting despite accommodating high-volume vehicular traffic.

STAMP



Double Arch Bridg	e, Natchez Trace Parkway
Williamson County,	Tennessee

Two precast segmental arches are used to support the bridge superstructure as it crosses TN Route 96.

**STAMP** 

- Photograph by N. V. Hanna

Eastern Federal Lands • Federal Highway Administration • U.S. Department of Transportation • Sterling, Virginia 20166



## **Voyageurs National Park**

International Falls, MN

New 3.2-mi entrance road to the Ash River Visitor Center, Voyageurs National Park, Minnesota. The waterways of the park were vital to the voyageurs, who were French-Canadian canoemen actively engaged in fur trading in the late 18th and early 19th centuries.

STAMP



# Linn Cove Viaduct—Blue Ridge Parkway

Grandfather Mountain, North Carolina

This viaduct crosses a huge boulder field and is precariously perched on the south face of Grandfather Mountain. The viaduct completes part of the missing link of the Blue Ridge Parkway that extends 470 miles from North Carolina to Virginia.

STAMP




#### **Canaveral National Seashore**

Brevard County, Florida

Because of its close proximity to the Kennedy Space Center, this road leading to Playalinda Beach was closed at times due to Space Center activities. As a result of the road relocation, the road now provides access to the beach year round.

STAMP




# George Washington Memorial Parkway

Arlington County, Virginia

This scenic parkway, a commuter route into the Nation's Capital, follows the Virginia side of the Potomac River opposite historic Georgetown in Washington, D.C. Stone bridges and guardwalls help preserve the parkway setting.

STAMP



# Shenandoah National Park

Skyline Drive, Virginia

This 105-mile-long park road offers scenic panoramic views and is enhanced with natural stone guardwalls, crash tested for the safety of the traveler.

STAMP

Photograph by N. V. Hanna

 $Eastern \, Federal \, Lands \, \bullet \, Federal \, Highway \, Administration \, \bullet \, U.S. \, Department \, of \, Transportation \, \bullet \, Sterling, \, Virginia \, 20166$